

Public Works Research Institute

IV 2016-2021 Medium to Long-term Plan





Message from the President



Kazuhiro Nishikawa President National Research and Development Agency Public Works Research Institute (PWRI)

The Public Works Research Institute (PWRI) is a national research and development agency that can trace its history back to the Road Materials Testing Department in the Ministry of Internal Affairs, established in 1921, and the Testing Laboratory of the Civil Engineering Department, Hokkaido Agency, Ministry of Internal Affairs, established in 1937. Throughout the intervening years, PWRI has been continually engaged in the resolution of various civil engineering technological issues, offering technical support after disasters, providing technical advice for national and local government, and engaging in research related to public works, such as rivers and roads.

The Public Works Research Institute started its six-year Fourth Medium to Long-term Plan on April 1, 2016. The primary aim of a national research and development agency like PWRI is to maximize research and development achievements; in other words, to maximize, for the nation as a whole, research and development that will contribute to further progress of the Japanese society in the people's livelihood, economy and culture. Based on this primary aim, in our sixyear plan, our mission is indicated by the Minister of Land, Infrastructure, Transport and Tourism and the Minister of Agriculture, Forestry and Fisheries. This mission is to return the benefits of research to society, and by doing so i) to contribute to the effective provision of high-quality social infrastructure and to the development of Hokkaido; and ii) to properly perform tasks related to the Land, Infrastructure, Transport and Tourism Ministry's strategy and to the promotion of agriculture, forestry, and fisheries by the Hokkaido development authorities. In addition, PWRI aims to engage, in a focused and intensive manner, in research and development activities that will contribute to:

- 1. Realization of a safe and secure society
- 2. Strategic maintenance, management, and renewal of public infrastructure
- 3. Realization of a sustainable and vibrant society

Based on the abovementioned goals, our fourth six-year plan contains 17 intended research and development programs that will allow us to respond in a focused and intensive manner to issues that will affect society in the future. These programs involve exploratory research and development initiatives that take into account the current situation (a declining trend in the working age population, a reduction in workers with construction skills, and an increase in the number of people retiring from work). We aim to pursue these programs in an effective and efficient manner by incorporating procedures such as offering technical advice, disseminating research and development results, utilizing civil engineering skills to make international contributions, and cooperating with other research institutes.

PWRI has long been involved in civil engineering technology research and development activities that will contribute to the efficient provision of high-quality social infrastructure. In the future, we intend to work diligently on research and development projects that meet both the short- and long-term needs of Japanese society. Alongside this, we intend to make an international contribution as a global center of civil engineering research and development. We would appreciate your continued support and cooperation in these regards.

Contents

- **1** What is the Public Works Research Institute?
- 2 History of the Public Works Research Institute
- **3** Organization
- 4 Medium to Long-term Objectives / Plan
- 5 R&D Program

23 Introduction of institutions

Tsukuba Central Research Institute

Construction Technology Research Department, Geology and Geotechnical Engineering Research Group, Water Environment Research Group, Hydraulic Engineering Research Group, Erosion and Sediment Control Research Group, Road Technology Research Group

Civil Engineering Research Institute for Cold Region

Cold-Region Construction Engineering Research Group, Cold-Region Maintenance Engineering Research Group, Cold-Region Hydraulic and Aquatic Environment Engineering Research Group, Cold-Region Road Engineering Research Group, Cold-Region Agricultural Development Research Group, Director for Cold-Region Technology Development Coordination, Director for Special Research

International Centre for Water Hazard and Risk Management (ICHARM) Water-related Hazard Research Group

Center for Advanced Engineering Structural Assessment and Research (CAESAR) Bridge and Structural Engineering Research Group

Innovative Materials and Resources Research Center (iMaRRC) Materials and Resources Research Group

- **34** Partnership with Other Organizations
- **35** Creation / Protection / Utilization of Intellectual Properties
- **36** Introduction of PWRI-Developed Technologies Utilized at Construction Sites
- 38 Technical Support
- 40 Dissemination of Research Findings
- 42 International Contribution
- 44 Introduction of Facilities
- 48 Lease System of Facilities
- 49 Open House
- 50 Map and Access to PWRI



What is the Public Works Research Institute?

The National Research and Development Agency Public Works Research Institute (PWRI) conducts high-quality studies as a core institution of civil engineering research in Japan. PWRI was founded to improve civil engineering technology by conducting research and development on civil engineering techniques, providing technical support, disseminating research results, etc., and to contribute to society by improving infrastructure and promoting development of Hokkaido.

PWRI began anew in April 2006, when the Civil Engineering Research Institute of Hokkaido, which had been established in 1937 as the Testing Laboratory of the Civil Engineering Department of Hokkaido Agency, was integrated into PWRI, which itself had been established in 1920 as the Road Materials Testing Department of the Ministry of Internal Affairs, and was transformed into a "national research and development agency" in April 2015.

The PWRI has been working towards the major objective of the National Research and Development Agency, which is to maximizing the effectiveness of the outcome of R&D, committing to the R&D to;

- 1. Realization of a safe and secure society
- 2. Strategic maintenance and renewal of public infrastructure
- 3. Realization of a sustainable and vibrant society











History of the Public Works Research Institute

		The second of the second
May 1921	Established as the Road Materials Testing Department in the Ministry of Internal Affairs	1.1.3.00
Sep. 1922	Reorganized as the Civil Engineering Laboratory in the Ministry of Internal Affairs (Hon-Komagome, Bunkyo-ku)	Establishment of the Road Materials Testing Department in the Ministry of Internal Affairs(1922)
		4/2 - 10 - 10 - 10 - 10 - 10 - 10 - 10 - 1
Aug. 1937	Founded as the Testing Laboratory of the Civil Engineering Department, Hokkaido Agency, Ministry of Internal Affairs	
		Great Kanto Earthquake (1923)
July 1948	Renamed as the Public Works Research Institute, Ministry of Construction	PH L CALL
July 1951	Renamed as the Civil Engineering Research Institute, Hokkaido Development Bureau	and a signature
Aug. 1960	Established the Chiba Branch	Opening the Kanmon Tunnel (1958)
Apr. 1961	Established the Kashima Hydraulics Laboratory Ise Bay Typhoon (Contraction of the second seco
Mar. 1979	Relocated and integrated in the Tsukuba Science City	
	20	Niigata Earthquake (1964)
Apr. 1988	Renamed as the Civil Engineering Research Institute	St SPANDE
	Opening the Tomei/M Expressway (196	eishing 9)
Jan. 2001	Reorganized as the Public Works Research Institute, Ministry of Land, Infrastructure and Transport	Unzen-Fugendake Pyroclastic Flow/ Debris Flow (1991)
Apr. 2001	Reorganized as the Independent Administrative Agency Public Works Research Institute, and the Civil Engineering Research Institute of Hokkaido, as part of reform of government, central ministries and agencies	
		AT AFER AG
Mar. 2006	Established the International Centre for Water Hazard and Risk Management	Great Hanshin Earthquake (1995)
Apr. 2006	Integrated the Public Works Research Institute with the Civil Engineering Research Institute of Hokkaido	
Apr. 2008	Established the Center for Advanced Engineering Structural Assessment and Research.	
		Great East Japan Earthquake (2011)
Apr. 2015	Reorganized as the National Research and Development Agency, Public Works Research Institute that aims to maximize the achievements of research and development, and established the Innovative Materials and Resources Research Center	
		Present Public Works Research Institute (2015)



Executives

President			
Vice President (2)	Auditor	Auditor (part-time)	
Councilor	Auditing Director	Executive Director for Research Coordination (2)	Executive Director for Geology
Executive Director for Earthquake Engineering]		
Management			
Audit Office	Compliance Management Office		
General Affairs Department	Planning and Research Administration Department	Administration Department	(Executive Director for Research Coordination)
General Affairs Division	Planning and Management Division	Administration Division	 Deputy Director for Research Coordination
Welfare Division	Research Evaluation and International Section	Accounting and Contract Division	Planning Division
Budget and Accounting Division	Facilities Management and Research Information Division		
Research			
Tsukuba Central Re	esearch Institute	Civil Engineering Research	Institute for Cold Region
Construction Technology Research Department	Advanced Technology Research Team	Director for Cold-Region Technology Development Coordination	Cold-Region Technology Promotion Division (Northern Hokkaido and Eastern Hokkaido Branch Office)
Deputy Director of Construction Technology Research Department	Technology Applications Research Team		Machinery Technology Research Team
Promotion Coordinator for Cold- Region Construction Technology			
Geology and Geotechnical Engineering Research Group	Geology Research Team	Cold-Region Construction Engineering Research Group	Structures Research Team
	Soil Mechanics and Dynamics Research Team		Geotechnical Research Team
l	Construction Technology Research Team		Geological Hazards Research Team
Water Environment Research Group	River Restoration Research Team	Cold-Region Maintenance Engineering Research Group	Materials Research Team
	Water Quality Research Team		Road Maintenance Research Team
l	Aqua Restoration Research Center	Cold-Region Hydraulic and Aquatic Environment Engineering Research Group	River Engineering Research Team
Hydraulic Engineering Research Group	 River and Dam Hydraulic Engineering Research Team 		 Watershed Environmental Engineering Research Team
	 Hydrologic Engineering Research Team 		Port and Coast Research Team
Erosion and Sediment Control Research Group	 Volcano and Debris Flow Research Team 		Fisheries Engineering Research Team
	Landslide Research Team	Cold-Region Road Engineering Research Group	Traffic Engineering Research Team
l	Snow Avalanche and Landslide Research Center		Snow and Ice Research Team
Road Technology Research Group	Pavement Research Team	Cold-Region Agricultural Development Research Group	Rural Resources Conservation Research Team
	Tunnel Research Team		Irrigation and Drainage Facilities Research Team
Director for Geological Research		Director for Special Research	Scenic Landscape Research Team
		Director for Geological Research	
ternational Centre for Water Hazard and Risk Manao	ement Center for Advanced Engineering Str		tive Materials and Resources Research Center

Bri	dge and Structural Engineering Research Group
-	Chief Researcher (Management System and Substructures)
╞	Chief Researcher (Rehabilitation and Earthquake Engineering)
┢	Chief Researcher (Structural Assessment and Superstructures)
	Chief Researcher (Inspection Technology and Concrete Structures)
Res	search Coordinator for Earthquake Engineering

Materials and Resources Research Group

Chief Researcher (Advanced materials and improvement) Chief Researcher (Recycling) Chief Researcher (Concrete and metallic materials)

Medium to Long-term Objectives / Plan

Medium to Long-term Objectives

Medium to long-term objectives are the objectives national research and development agency must achieve during a period of not less than five years and not more than seven years, decided by the competent minister and instructed to relevant national research and development agency. The Minister of MLIT and the Minister of MAFF announced the PWRI the 4th medium-and long term objectives on February 29, 2016.

Medium to Long-term Plan

The Medium to Long-term Plan was planned to achieve the medium to long-term objectives, and created by a national research and development agency for a purpose of obtaining the authorization for such a plan from the competent minister. In PWRI we created the Medium to Long-term Plan based on the 4th medium to long-term objectives and received the approvals from the Minister of MLIT and the Minister of MAFF on March 31, 2016.

The 4th medium to long-term objectives of PWRI

Period for the medium to long-term objectives

For 6 years from April 1, 2016 to March 31, 2022

Role of PWRI (mission)

"Maximization of research and development achievements" is the mission of the Public Works Research Institute. In other words, we, as the entire nation, "maximize" creation of research and development achievements that contribute to people's lives, economy, healthy development of culture and other public interest. Based on the primary purpose of the national research and development agency, as a core research base for civil engineering in Japan, we will contribute to the promotion of efficient maintenance and the development of Hokkaido for quality public infrastructure through giving research results back to society and disseminating results. We execute our mission following the national policy for the land, infrastructure and transportation as well as for the promotion of agricultural and fishery industries.

We will conduct research and development to gain the technological knowledge that could be used for establishing the relevant policies and technical standards, thus we will maximize results of research and development. These are the examples: the risk management technology for water-related disasters occurring more frequently and severely, damage mitigation technology for snow and ice disaster due to climate change, effective implementation method of maintenance responding to aging of the stock of infrastructure, approach to river channel planning technology for the conservation of the river environment. These will contribute to building sustainable national land against disasters and also maintain, organize and use the foundation of the national land. They also contribute to formation of sustainable national land with safety and security by appropriate management.

We will strive to understand the needs of infrastructure particularly in order to fulfill its mission to support the national and local governments, which are responsible organizations of public infrastructure for road/rivers. We work closely with the business of the Regional Development Bureau of MLIT and the Hokkaido Regional Development Bureau. We also maximize the research and development efforts of the entire Japan, including research results of universities and private sectors. Therefore, we will make even more efforts to promote cooperation with people-to-people exchanges and joint research.

Taking into account of PWRI's strong points, during this medium to long-term plan period, we will focus on our R&D efforts on:

- 1. Realization of a safe and secure society
- 2. Strategic maintenance and renewal of public infrastructure
- 3. Realization of a sustainable and vibrant society

We also promote R&D on civil engineering technologies adjusting to effective improvement of caliber social infrastructure in snowy and cold regions, covering approximately 60% of Japanese areas.



PWRI will work on the following issues revealed at the medium to long-term objectives to focus on socially demanding issues while looking at the future.

1. Contribution to realization of a safe and secure society

2. Contribution to strategic maintenance and renewal of public infrastructure

3. Contribution to realization of a sustainable and vibrant society

For achieving these issues effectively and efficiently, PWRI categorizes these issues as "R&D programs" by the subjects to be solved, or the method of such as technical instruction and technological dissemination. By these units of methods, we establish 17 research and development programs and proceed efficiently.

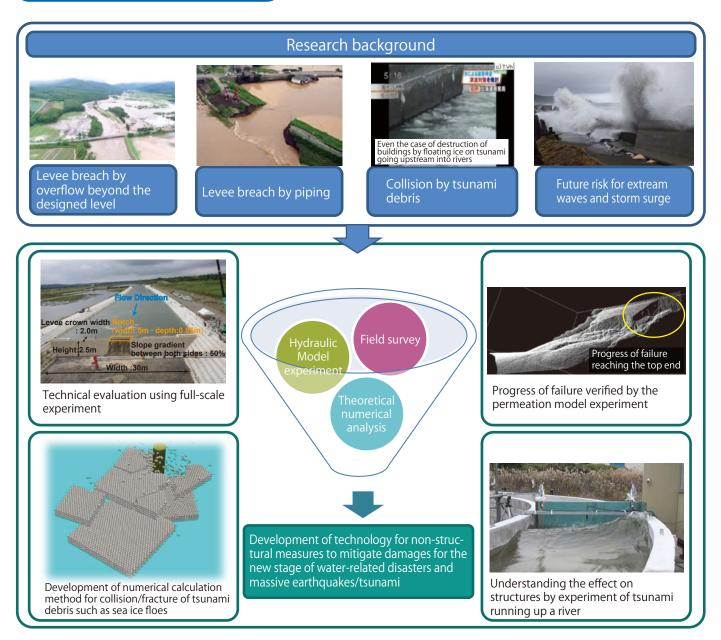
R&D Program

	(1) Development of design technique for disaster prevention facilities against recently more frequent and intense water hazards
1. Contribution	(2) Development of technology to support risk management for water-related disasters occurring more frequently and severely in Japan and overseas
to realization of a safe and	(3) Development of technology to prevent or mitigate damages from sediment-related disasters caused by sudden natural phenomena
secure society	(4) Development of seismic technology for strengthening earthquake resilience of infrastructure facilities
	(5) Development of technology for the mitigation of snow and ice disasters caused by extreme weather
2. Contribution to strategic	(6) Development on the efficiency and reliability of the maintenance cycle
maintenance and renewal	(7) Research on renewal and new construction technology aiming at longer-life and efficiency of maintenance for public infrastructure
of public infrastructure	(8) Research on the maintenance and reconstruction of the infrastructure subject to frost damage and combined effect of deterioration
	(9) Development of technology for public infrastructure construction to achieve sustainable construction recycling
	(10) Research on effective use of resources/energy focusing on sewer facilities
	(11) Development of river channel management technology that satisfies both flood control and environmental sustainability
3. Contribution to realization	(12) Development of sustainable sediment management technology in sediment transport system
of a sustainable	(13) Development of water quality management and control techniques for regional water use and aquatic ecosystem conservation
and vibrant society	(14) Research on ensuring the safety and reliable road transport services in winter
	(15) Study on improving landscapes and the efficient use of infrastructure for attractive local development
	(16) Research on maintenance and management of agricultural infrastructure in the snowy cold regions contributing to improving food supply
	(17) Study on the development and conservation of fishery infrastructure of cold waters that contribute to strengthening food supply capacity

(1) Development of design technique for disaster prevention facilities against recently more frequent and intense water hazards

Research Summary

Research period: FY 2016 - FY 2021 Program leader: Director of Cold-Region Hydraulic and Aquatic Environment Engineering Research Group



In recent years, intensive and heavy rainfalls in local areas cause frequent floods that is beyond the capacity of facilities. Levees are destroyed by overflow and seepage, and river structures are damaged by high-speed flow. In addition, due to the 2011 Great East Japan Earthquake, working on tsunami disasters has become an urgent issue.

Furthermore, the technology capable of responding to hydrographic changes such as massive waves caused by the low-pressure is required, because frequent low-pressure system developing into a powerful level equal to typhoon due to climate change is expected to approach the coastal area facilities.

However, the research has not been fully conducted to establish technologies to make higher resilience against devastating destruction. For this reason, in this research, we develop

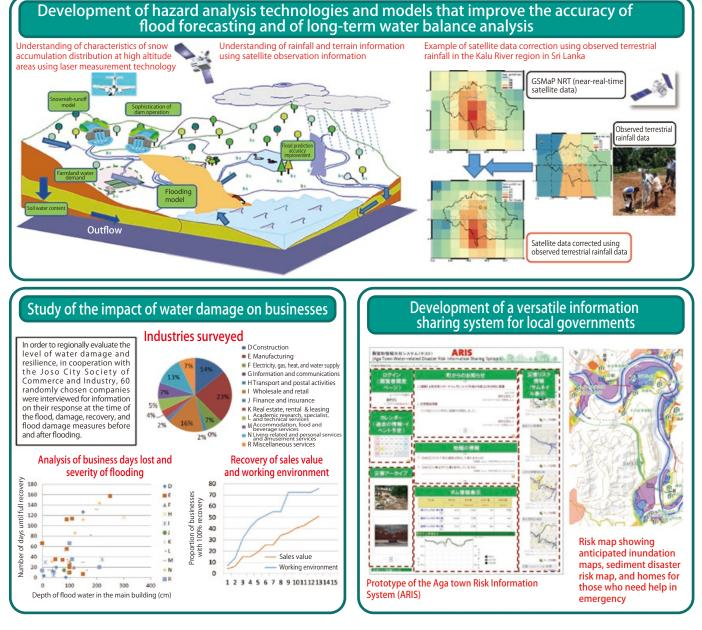
technology for structural measures to mitigate damages against the new stage of water-related disasters and massive earthquake/tsunami caused by climate change in consideration of the external force of disaster at the level of reaching maximum and causing shocking destruction. In order to achieve these goals we will work on the following research topics.

- (1) Development of technology for evaluation/strengthening river levees against overflow and erosion
- (2) Development of technology for evaluation/investigation of safety of river levees against water permeation.
- (3) Development of technology for evaluation of impact of tsunami on structures and design method
- (4) Development of technologies appropriate for hydrographic changes due to climate change

(2) Development of technology to support risk management for water-related disasters occurring more frequently and severely in Japan and overseas

Research Summary

Research period: FY 2016 - 2021 Program leader: Director of Water-related Hazard Research Group



In recent years, rainfall events have become more localized, intensive, and extreme; for example, more events with an hourly rainfall of over 50 mm have been observed throughout Japan. In the future, due to the impact of global warming, more regions of the country will suffer from extreme rainfall that may be even more intensified and frequent. In contrast, snowy cold regions are projected to have a shorter snowfall period and, as a result, less snowpack.

In this research project, we aim to develop technologies to characterize water-related disasters in terms of meteorology, hydrology and resulting damage. We will also develop technologies for various organizations to cope better with disasters using technologies for collecting and providing information. The following are the main research goals:

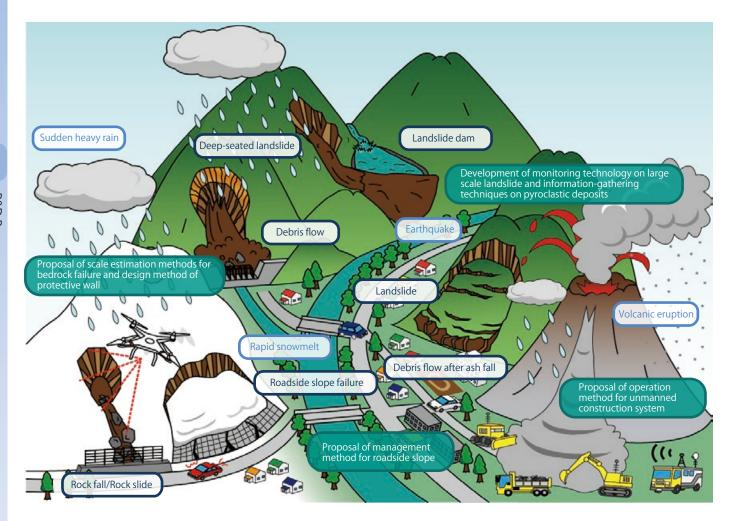
- Development of technologies and models for improving accuracy of flood forecasting and long-term water balance analysis
- (2) Development of technologies for analyzing water disaster hazards in various natural and local conditions, methods for water-related disaster risk assessment using highly accurate, advanced estimation approaches, and indicators for evaluating the effectiveness of disaster prevention measures
- (3) Development of methods for producing, utilizing and communicating useful information on disaster prevention and disaster status to assist efforts in disaster prevention and mitigation

These technologies and methods will be used to establish systems to estimate damage and risk using real-time observation information. Such systems will make reliable disaster information readily available for municipal disaster management personnel, who will thus be able to make well-informed decisions for effectively fighting floods and leading safe evacuation in time of disaster. R&D Program

(3) Development of technology to prevent or mitigate damages from sediment-related disasters caused by sudden natural phenomena

Research Summary

Research period: FY 2016- 2021 Program leader: Director of Erosion and Sediment Control Research Group



In recent years, the impact of climate change has caused more adverse events than statistically expected, and the risk of sediment-related disasters has increased. Moreover, sedimentrelated disasters have required emergency response after unexpected natural phenomena, such as volcanic eruptions, large-scale earthquakes, sudden heavy rain, or rapid snowmelt. Technological countermeasures are therefore required to minimize damage, speed up the initial disaster response, and make responses more effective.

This study lists the following three targets needed to speed up and make more effective the initial response aimed at preventing or mitigating the damage or impact from such a sediment-related disaster:

- (1) Development of technology for monitoring sedimentrelated events and for inspecting and maintaining roadside slope
- (2) Development of technology to estimate the range of sediment movement and technology to assure safety of road traffic.

(3) Development of the design technology and the robot technology to prevent/reduce sediment-related disasters.

(1) We conduct research on technology that is able to identify, at an early stage, locations at risk of a sediment-related disaster, methods of inspecting roadside slope with regard to sudden heavy rain and snowmelt, and relevant monitoring and management technology. (2) Our research relates to improvement in the accuracy of technology that estimates the likely area of debris-flow damage, methods of evaluating the safety of roadside slope during sudden heavy rain or snowmelt, and evaluation of the risk of soil movement. (3) We conduct research on unmanned construction technology for use at dangerous disaster sites, including near volcanic eruptions, and on technological measures for dealing with sediment-related disasters.

We aim to develop countermeasures against sudden sedimentrelated disasters by reflecting the results of this research in technical standards.


(4) Development of seismic technology for strengthening earthquake resilience of infrastructure facilities

Research Summary

Research period: FY 2016 - 2021 Program leader: Executive Director for Earthquake Engineering

Research background • Needs

- There is a high probability of the imminent occurrence of large-scale earthquakes (massive earthquake in the Nankai Trough, Tokyo Inland Earthquake)
- Recent large-scale earthquakes caused various types of damage, severely affecting society (e.g., Great East Japan Earthquake of 2011, Kumamoto Earthquake of 2016, Hokkaido Eastern Iburi Earthquake of 2018).
- It is necessary to develop technologies that will contribute to protecting human lives, maintaining important infrastructure functions, minimizing disaster damage, and facilitating quick recovery, based on lessons learned from past earthquake disasters.



Research contents

- The following technologies will be developed for road and river structures (e.g., bridges, embankments, levees) and soft grounds.
 - Technology for minimizing damage of structures against earthquakes and recovering the damage quickly
 - Seismic design technology consistently applicable for ground, underground, and aboveground structures.
 - Liquefaction evaluation method for soil layers considering the effect on structural responses

Aim is to help realize a resilient society through applying research findings to society (proposals to reflect them in standards and projects)

It is pointed out that there is a high probability of the imminent occurrence of large-scale earthquakes, such as Nankai Trough Earthquake and Tokyo Inland Earthquake, all over in Japan. In the Great East Japan Earthquake of 2011, the wide areas of Pacific Ocean coast from Hokkaido to Kanto suffered the extensive damage by the strong shaking and huge tsunami. Moreover, strong vibrations and large-scale ground deformation had serious impacts on public infrastructure struck by the 2016 Kumamoto earthquake. And unprecedented large-scale slope collapses, liquefaction etc. caused severe damage during the 2018 Hokkaido Eastern Iburi Earthquake.

For such earthquakes, pressing issues are to prevent and minimize the earthquake damage, and to improve the earthquake resilience (strong and resilient against earthquakes) of infrastructure facilities including; road facilities which play a key role for emergency/life-saving activities and transportation of emergency goods; river facilities to prepare for the tsunami or flood occurred in a complex way after earthquakes.

This research consists of the following three segments for the purpose of development of the countermeasure technology to

prepare for large-scale earthquakes and complex disasters after the earthquake that exceeds the past experience.

- Development of technology for minimizing damage of structures against earthquakes and recovering the damage quickly
- (2) Development of seismic design technology consistently applicable for ground, underground, and aboveground structures.
- (3) Development of liquefaction evaluation method for soil layers considering the effect on structural responses

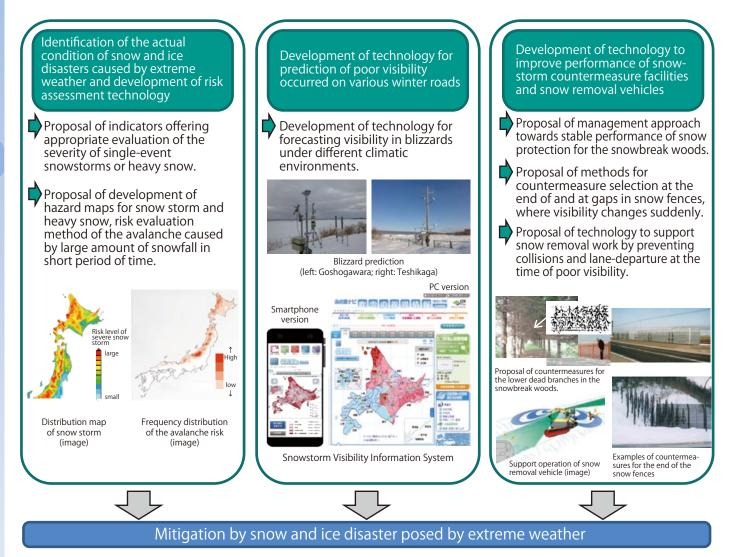
We develop and improve the evaluation method of seismic performance and seismic measures for road bridges, road soil structures, soft ground, and river structures.

With proposing practical application of developing technology and the reflection to the technical standards and manuals, we aim to contribute to the realization of earthquake resilient society by minimizing damage of infrastructures and recovering functions quickly at the time of disasters for future large-scale earthquakes.

(5) Development of technology for the mitigation of snow and ice disasters caused by extreme weather

Research Summary

Research period: FY2016 - 2021 Program leader: Director of Cold-Region Road Engineering Research Group



In recent years, a large number of vehicles stranded on the roads, traffic closure for long hours and isolation of communities have caused by unusual snow storm, snow falls, and avalanches due to effect of climate change.

Therefore, in this research program, we are committed to realizes the three goals below based on "technology development in order to reduce the damage caused by snow and ice disasters that extreme weather will bring".

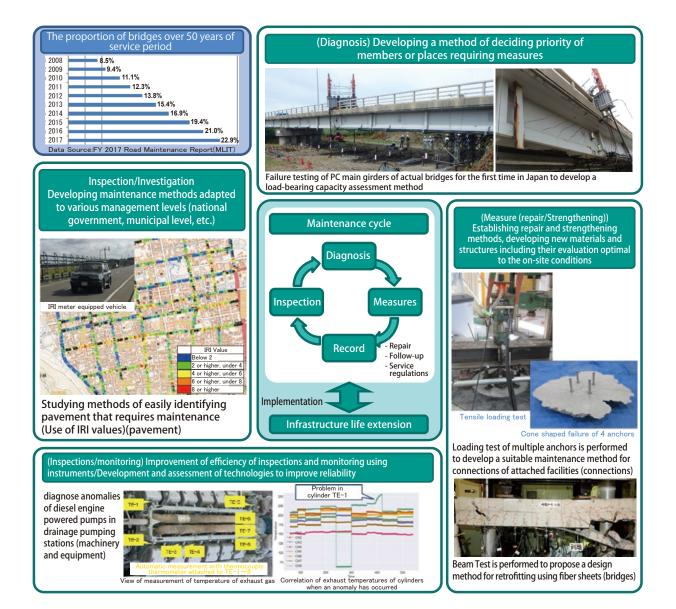
- Identification of the actual condition of snow and ice disasters caused by extreme weather and development of risk assessment technology
- (2) Development of technology for prediction of poor visibility occurred on various winter roads
- (3) Development of technology to improve performance of snowstorm countermeasure facilities and snow removal vehicles

We will give research result of above goals back to society and continue to support reduction of traffic interruption or damages to communities caused by snow and ice disaster which have occurred more frequent and complex.

(6) Development on the efficiency and reliability of the maintenance cycle

Research Summary

Research period: FY2016-2021 Program leader: Director of Bridge and Structural Engineering Research Group



Currently, aging of public infrastructure has been progressing rapidly. The serious damage due to deterioration occurred in Sasago tunnel and it caused the accidents. Aging of social capital has become major social problem.

In order to respond to these challenges, we need to implement maintenance cycle without fail and ensure to keep the health of social capital.

In this research we work to solve the following technical problems that we face at each phase of maintenance cycle (inspection, investigation, diagnosis, measures (repair and reinforcement)).

 Inspection/Investigation: technology to improve efficiency and reliability of monitoring and investigation contributing to improvement of the reliability at time of diagnosis

- (2) Diagnosis: determining methods to identify area/parts where countermeasures are needed and the degree of urgency (priority)
- (3) Measures: Establishing repair and strengthening methods, developing new materials and structures including their evaluation optimal to the on-site conditions

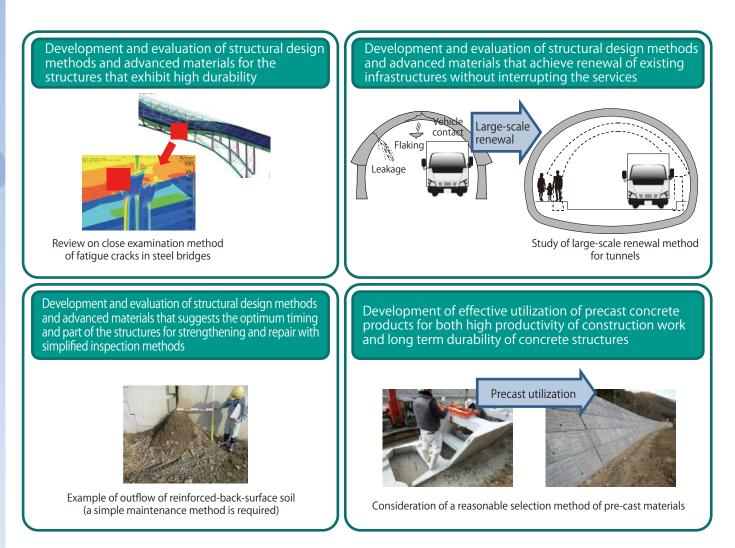
We also work on the development of maintenance technology appropriate for the various management levels, such as consideration for the service level of properties that the municipality managements control.

Thus, we will continue to contribute to the health of the social capital in order to achieve a spiral up in the technical aspects of the maintenance cycle.

(7) Research on renewal and new construction technology aiming at longer-life and efficiency of maintenance for public infrastructure

Research Summary

Research period: FY2016-2021 Program leader: Director of Road Technology Research Group



Japan's stocks of public infrastructure were intensively improved during the period of rapid economic growth and now the increasing aging infrastructures are concerned. It is important to renew or enlarge the service life for these existing infrastructures without interrupting their service. Under the severe fiscal situation, in order to ensure renewal or repair of infrastructure and, it is essential to conduct strategic maintenance work with consideration of priority and consequences of the infrastructures. For structures which have high priority, we need to achieve high durability to reduce their lifecycle costs. On the other hand, management level is not really high but for a huge number of simple structures, it will be advantageous to achieve structures that can clearly show you timing of renewal and locations needed for renewal using simple inspection methods.

In addition, decline of working-age population has affect the

construction sector. Even if workers engaged in the construction industry is declined, we need to realize an improvement of productivity in order to efficiently renew public infrastructure. For example, we will need engineering development to build high quality structures efficiently using the precast concrete products.

This research program aims to establish evaluation methods necessary for development of material and construction in order to commercialize the new technology that can adapt to society's needs. We will also propose such research results reflected in the standards of various design guidelines.

(8) Research on the maintenance and reconstruction of the infrastructure subject to frost damage and combined effect of deterioration

Research Summary

Research Period: FY2016-2021 Program leader: Director of Cold-Region Maintenance Engineering Research Group



Propose application in standards and disseminate research results through technical guidance

Prolonging the service life of infrastructures in the snowy and cold regions and ensure saety/security

For the aging of public infrastructure, we need to understand the conditions of deterioration according to various effects such as environmental conditions and make a plan of maintenance and renewal based on the importance of facilities. We also need to establish a series of systematic engineering. Particularly for the public infrastructure in the snowy and cold regions, frost damages and deterioration by combined effect such as low temperature, snow, frost, frost heave, freeze-thaw, snowmelt water, salt occur due to harsh environments. However, countermeasures for these deterioration caused by combined effect has not fully developed yet.

For bridges, rivers and coast of concrete structures, paving, heave cut slope, in this research we develop structure-specific technology and common technology targeted at frost damage and its deterioration by combined effect/damage mechanism with related to the following 4 items;


- (1) Establishment of efficient inspection, diagnosis and evaluation methods of frost damage/deterioration by combined effect
- (2) Establishment of a reliable repair/reinforcement technology for frost damage/deterioration by combined effect
- (3) Establishment of technology of durable reconstruction and new construction for frost damage/deterioration by combined effect
- (4) Systematization of inspection, diagnosis, assessment, repair/ reinforcement, reconstruction/new construction related to infrastructures due to frost damage/deterioration by combined effect.

We support to help maximize and extend the life of infrastructures in the snowy and cold environment by applying these technologies to the infrastructure, which will contribute to maintenance, development and utilization of the land structure to support the safety and security and economic growth.

(9) Development of technology for public infrastructure construction to achieve sustainable construction recycling

Research Summary

Research period: FY2016-2021 Program leader: Director of Materials and Resources Research Group

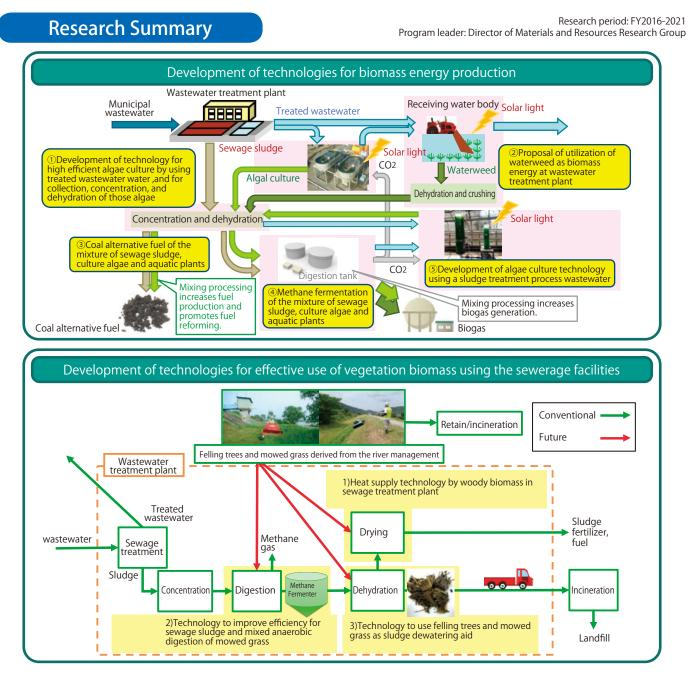


Establishment of a sustainable society has become an important proposition that we are responsible on a global scale. Among other things, our nation with poor natural resources needs to effectively use the wastes and strive to build a recycle-oriented society.

The construction sector generates construction by-products due to update of the structures, such as concrete blocks, asphalt blocks, and surplus soil. Efficient use of these construction byproducts without disposal reduces burden of the disposal sites and also helps conservation of natural resources. So far, such construction by-products have been utilized and we have obtained certain results, however, the amount of construction by-products will continue to increase in the future along with the full-scale constructions of the 2020 Summer Olympics and Paralympics in Tokyo and full-fledged maintenance and renewal work for existing structures. Further expansion of utilization is expected in order to properly maintain the resource circulation including the construction by-products. Specifically, we conduct research on further expansion of utilization of concrete recycled aggregate, clarification of applicable conditions in case of using a lot of recycled aggregate, and expansion of utilization of warm mix asphalt pavement technology for recycled asphalt pavement.

On the other hand, due to the large-scale tunnel construction, surplus soil occurrence from construction is expected. It is necessary to enhance environmental safety assessment and countermeasures for surplus soil. We conduct research on development of regulations for surplus soil including natural heavy metals, evaluation for sources in accordance with the environmental characteristics of the element type, and practical use of efficient countermeasure at low costs.

(10) Research on effective use of resources/energy focusing on sewage facilities



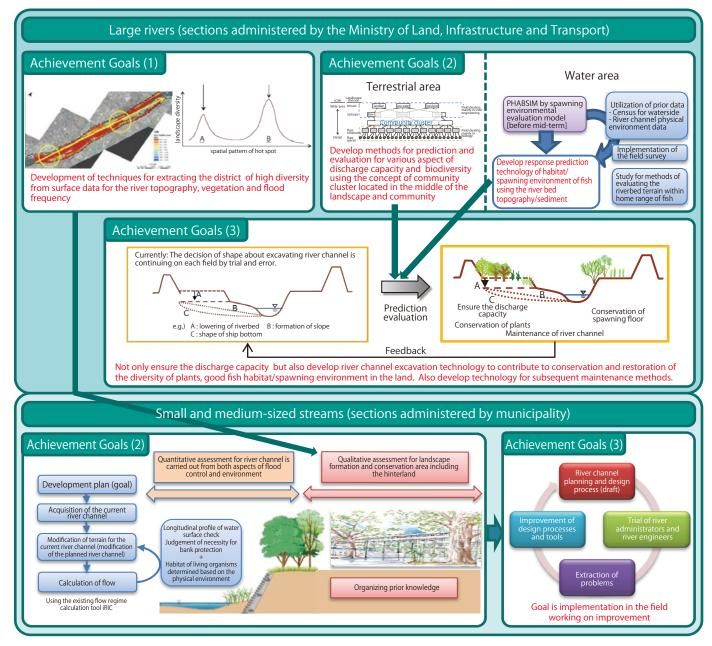
There is a growing expectation for renewable energy towards building of a recycle-oriented society. "Basic Energy Plan" that was approved by the Cabinet in 2014, shows the promotion policy of effective use of the sewage sludge as one of the renewable energy. The Ministry of Land, Infrastructure, Transport and Tourisum has set "New sewage works vision" and it shows resource-intensive, energy supply base and self-reliance sewage treatment plants as a medium-term goal. It includes facilitation of new technological development such as mixing process of sewage sludge and other biomass and extraction methods of useful algae using nutrients in the sewage. On the other hand, for example, biomass such as mowed grass and logging produced in rivers are required to be used without simply disposing. In particular the sewage treatment facilities are expected to accept biomass and use as energy required for sewage treatment.

In this program, in light of these circumstances, we develop production methods for biomass energy and aim to achieve highly efficient alga culture using the treated wastewater and embark on the studies in advanced technologies for collection, concentration and dehydration for algae culture. We also examine the applicability of mixture of algae culture/water plants and sewage sludge to the coal alternative solid fuel. Technology for utilization of wood chips and pellets as dehydration agent for sewage sludge is also a part of our research.

(11) Development of river channel management technology that satisfies both flood control and environmental sustainability

Research Summary

Research period: FY2016-2021 Program leader: Director of Water Environment Research Group



Water system such as rivers and lakes is an important foundation of biodiversity and its loss has continued. In the future we need to set the management objectives of the specific river environment. The urgent tasks are recovery of biodiversity from the losses and maintenance of good conditions. On the other hand, a huge increase of risks resulting from water disasters are also expected. So, it is necessary to promote the river management by taking disaster prevention/mitigation and the natural environment as an integral part while clarifying management objectives.

This research consists of the following three segments for the purpose of development of planning, design, maintenance technology for river channels based on a set of conservation/ formation area of the river environment.

(1) Development of space management technology with a

focus on the river landscape, biological growth and habitat.


- (2) Development of response/prediction techniques for vegetation and fish towards for human alteration such as a river channel excavation
- (3) Development of river channel excavation technology that satisfies flood control and environment as well as maintenance technology

Through these, we aim to satisfy both flood control and environment and propose river channel planning/design for easy maintenance and maintenance/management techniques to maintain the river environment in good condition. Research results will be reflected in basic guidelines and technical standards to disseminated to the sites.

(12) Development of sustainable sediment management technology in sediment transport system

Research Summary

Research period: FY2016-2021 Program leader: Director of Hydraulic Engineering Research Group



Consistent comprehensive sediment management from the mountains to the coast is required to solve the safety and operation issues caused by the flow of sediment, and preserve the natural environment and landscape formed by sediment.

The development of technology that contribute to the realization of the development and effective sediment management of technology to contribute to the collection and analysis of data related to sediment transport can be found in the still developing stage. For promotion of comprehensive sediment management, we are still in the process of developments of technology for data collection/analysis about sediment movement and technology for realization of efficient sediment management.

(1) Development of technology for monitoring sediment dynamics


- (2) Development of technology for prediction and evaluation for impacts of changes in sediment dynamics on aquatic and terrestrial environments and development of the sediment management technology with these prediction and evaluation
- (3) Development of technology for sediment management technology using water level difference

With the development of technology, we aim to contribute sediment dynamics monitor, survey and prediction of sediment production source, prediction and evaluation for impacts of changes in sediment dynamics on river environment, sustainable sediment management by sediment supply. R&D Program

(13) Development of water quality management and control techniques for regional water use and aquatic ecosystem conservation

Research Summary

Research period: FY2016-2021 Program leader: Director of Water Environment Research Group



Although various improvement measures for water quality have been implemented, serious issues are still found in water environments, such as infectious diseases that influence social activities, ecological effect of chemical substances derived from products for daily use, and occurrence of algal bloom and musty odor in reservoirs. Therefore, new strategies for evaluation, monitoring and management are required to respond to these issues. In addition, it is important to apply these techniques to the basins in an integrated manner to improve environmental quality.

In this R&D program, in order to respond to these challenges we will promote researches towards achieving the following 3 goals:

(1) Development of assessment and monitoring methods

to understand the water environments of basins with accuracy and speed.

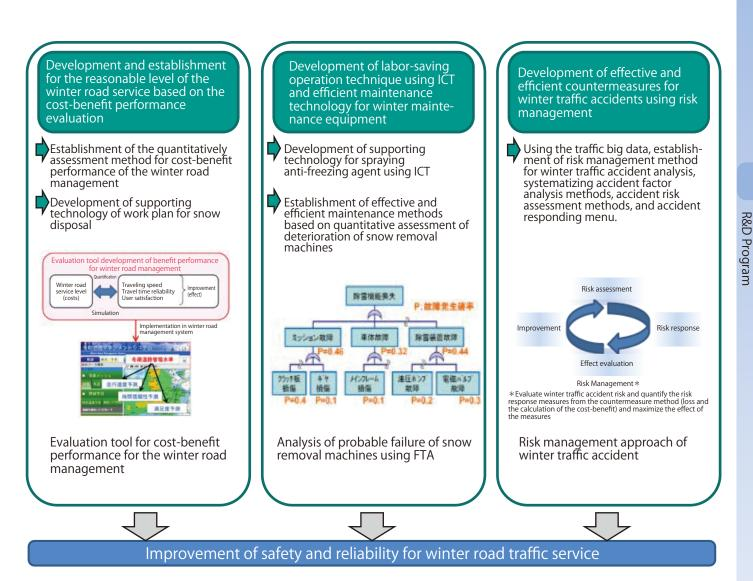
- (2) Development of adequate water treatment technology for the mitigation of water quality risks.
- (3) Development of water quality management focused on the bottom layer environment and the inflow change in stagnant water areas.

We aim to reflect these developments to the planning of the administrative measures and technical standards by the national government towards the improvement of water environmental quality, conservation of regional water use in basins, living environment and the aquatic ecosystem.

(14) Research on ensuring the safety and reliable road transport services in winter

Research Summary

Research period: FY2016-2021 Program leader: Director of Cold-Region Road Engineering Research Group



Japan is facing the nationwide problems such as population decline, aging population, large-scale disasters, and financial shortage. In the snowy and cold regions, it has been more difficult for the government to continue to provide the same winter road services due to the financial deterioration. Therefore, the Ministry of Land, Infrastructure and Transport, has launched a compact + network of the national land structure (National Spatial Planning approved by the Cabinet, August 2015).

We must have the inter-regional cooperation and sharing functions by strengthening of the transportation network in order to realize this national land structure in the cold and snowy region. We also need to ensure the safe and reliable winter road traffic service.

In this research program, we have 3 achievement goals and

set the "development of management technology techniques contributing to the safety and reliability of the winter road traffic services" as a program goal.

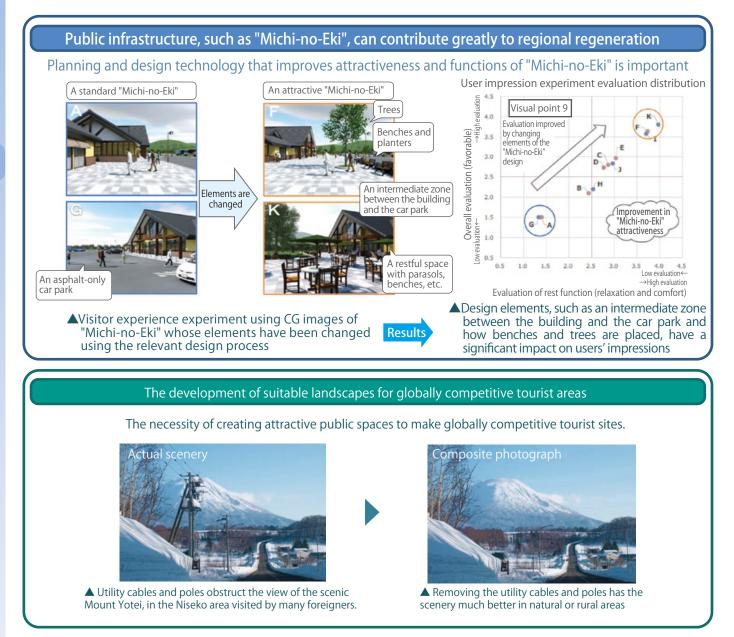
- Development and establishment for the reasonable level of the winter road management based on the cost-benefit performance evaluation
- (2) Development of labor-saving operation using ICT and efficient maintenance technology for winter road management
- (3) Development of countermeasure technology for effective and efficient winter traffic accident by risk management

By giving these research result back to society we will support safe and reliable winter load traffic services in the snowy and cold regions.

(15) Study on improving landscapes and the efficient use of infrastructure for attractive local development

Research Summary

Research period: FY 2016 - FY 2021 Program leader: Director of Special Research.



Scenic landscape is an essential element in rich living environment and also plays a significant role in making regions more attractive and in promoting tourism and interaction among them. Regeneration to a characteristic region requires the creation, protection, maintenance, and utilization of good public spaces. The following are three goals of this project.

- (1) The development of a landscape evaluation technique for infrastructure in public works
- (2) The development of planning, design and management

techniques to promote the landscape improvement of outdoor public spaces which enhance regional attractiveness

(3) The development of technical support for the application and use of utility infrastructure in light of regional revitalization

We will contribute to enhancement of Japan's image and conduct a community support to create a rich living environment by maximizing the result of our studies.

(16) Research on maintenance and management of agricultural infrastructure in the snowy cold regions contributing to improving food supply

Research Summary

Research period: FY 2016-2021 Program leader: Director of Cold-Region Agricultural Development Research Group



The target of the self-sufficient rate was set a 45% with the calorie-base in the "Food, Agriculture and rural basic plan (March 2015)" of Japan while the relationship between food supply and demand has become tight. The importance of the agriculture in Hokkaido, with the large food supply capacity, is increasing to achieving this. The urgent need of the development of food production infrastructure using the new technology is required. For this reason, we develop technology for the following topic related to implementation and maintenance of the agricultural infrastructure.

(1) Development of technology for maintenance and management techniques for large-sized paddy field

Accommodating with decline of workforce/aging population and expansion of the farming scale, we propose the following technologies; improvement of large-sized paddy field in accordance with the soil properties, advanced utilization technology of groundwater level control system in large-sized paddy field, irrigation and drainage technology harmonized with the surrounding hydrological environment in the maintenance section of large-sized paddy field.

(2) Development of maintenance and renewal technology of irrigation facilities

Deterioration of irrigation facilities have been progressing and now appropriate maintenance for these facilities are required. We develop methods of diagnosis and evaluation for deterioration by combined effect of freezing damages and wear occurred in the irrigation facilities in the snowy and cold regions. We also develop methods of repair and reinforcement appropriate for these problems, and planning technology for disaster response to risks needed for large-scale disasters.

(3) Development of technology for irrigation considering harmony with the environment

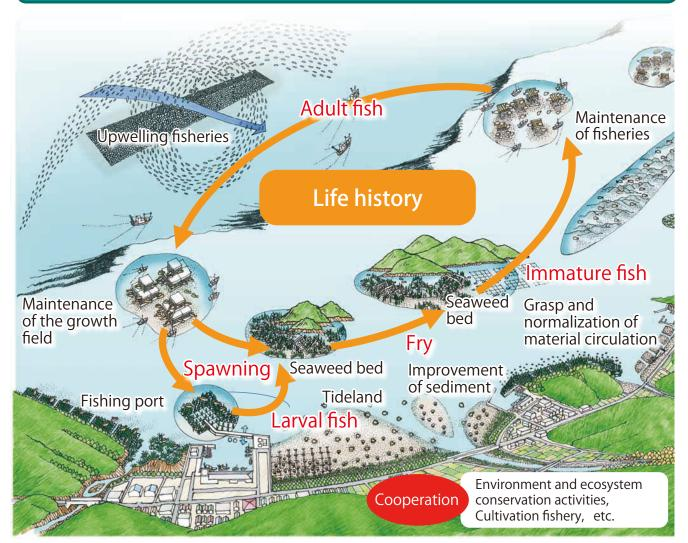
With requirement of agriculture in harmony with the environment, we propose the energy-saving type of treatment technique for dairy cattle manure slurry in slurry irrigation facilities, and evaluation technology and measures of water quality environment in dairy farming area.

(17) Study on the development and conservation of fishery infrastructure of cold waters that contribute to strengthening food supply capacity

Research Summary

Research period: FY2016– 2021 Program leader: Director of Cold-Region Hydraulic and Aquatic Environment Engineering Research Group

The creation of favorable habitat space by promoting fishery environmental improvement (long-term plan for maintenance of fishing port and fishing ground)



Reference from the Fisheries Agency website

With increase of the world population, dietary changes and the frequent occurrence of abnormal weather, there is a possibility that the relationship of food supply and demand in the world is tightening. In the future, the role of the fishery industry in Hokkaido, which has the country's largest food supply capacity, increases even more than ever before. It is essential to improve resource productivity of Hokkaido in surrounding waters and strengthen fishery products.

For this reason, in rivers, coastal areas and surrounding ocean of Hokkaido, we will improve the protection/nurturing function of coastal structures and develop the technology to support the sustainable use of fishery resources. We also promote cultivating fisheries by aquaculture that takes advantage of the quiet fishing port harbor waters, and maintain and improve productivity of the fisheries by large-scale fisheries development. This makes it possible to raise the productivity of the entire ecosystem and promote the fishing area by support of cultivating fisheries. We work in the following research topics to achieve these objectives.

- (1) Develop and maintain assessment technology for the protection/nurturing function of fishery living organisms in coastal facilities.
- (2) Create comprehensive assessment methods concerning the development effectiveness of large-scale fisheries
- (3) Develop effective use and maintenance technology of the fishing harbor to strengthen support of the firming fishery
- (4) Create impact assessment and improvement methods concerning the river structures and costal structures by understanding of swimming behavior of high-valued fish.